











**Indiana Area Senior High School Indiana Area Junior High School Kennedy King Park White Township Recreation Complex IUP aquatics facilities Indiana Country Club IUP College Lodge** 

### To Indiana Area **Senior High School**

450 North 5th Street Indiana PA 15701 Phone: 724-463-8562 Football (junior and senior high) Soccer (senior high)

Volleyball (senior high)

Basketball (senior high)

Wrestling (senior high)

Track & Field (junior and senior high)

Rifle (senior high)

Boy's Lacrosse (senior high)
Girls' Lacrosse (senior high)

	Girls' Lacrosse (senior high)
	Boys' Rugby Club (senior high)
From Pittsburgh:	*RT 22 To RT 119 North (to Indiana) *follow RT 119 North to Clymer/Indiana Exit *RT 119 will turn into RT 286 West *Exit Jimmy Stewart Airport & Indianaleft lane *at lightbear right onto Philadelphia Street *turn right onto North 5th Street—Indiana Fire Company & Subs and Suds on corner *continue on North 5th Street for 4 blocks *Senior High on left (you will pass the junior high)
From Saltsburg:	*RT 286 becomes Oakland Ave. Follow to Philadelphia Street. (Library and church on corner) turn right onto Philadelphia Street * continue 4 blocks to N. 5 Street (you need to be in the left lane) *at 5th and Philadelphia Street turn left onto North 5th Street – Indiana Fire Company & Subs and Suds on corner *continue 4 blocks to senior high (you will pass the junior high)
From Kittanning:	*RT 422 to Indiana *Philadelphia Street Exit *Continue straight on Philadelphia Street to N. 5th Street, need to be in the left turning lane after you pass 6th Street. *Turn left on North 5th Street - Indiana Fire Company & Subs and Suds on corner *Go 4 blocks, senior high is on the left. (You will pass the junior high.)
From Punxsutawney:	* RT 119 South to Creekside Exit- *RT 119 then becomes N. 4th Street * Follow N. 4th Street to first light at S & T Bank; turn right onto Chestnut Street, the junior high school will be on your left. At first stop sign turn right onto North 5 <sup>th</sup> Street. Senior High is 2 blocks ahead on the left.
From Altoona:	* RT 220 to RT 22 to RT 422; Exit at Sixth Street and turn right. *Follow 6th Street to Philadelphia Street (Old Courthouse and Fox's Pizza) and turn right. *Continue on Philadelphia Street 1 block to 5th Street. Need to be in left turning lane - Indiana Fire Company & Subs and Suds on corner *Turn left on N. 5th Street & continue 4 blocks; senior high is on the left. (You will pass the Junior High School.)







### To Indiana Area Junior High School

245 North Fifth Street Indiana PA 15701 Phone: 724-463-8568 Basketball (junior high) Volleyball (junior high) Wrestling (junior high)

E D'u.ll	*DT 00 (* DT 440 Neath (* Le Pere) * Falle - DT 440 Neath (*
From Pittsburgh:	*RT 22 to RT 119 North (to Indiana) * Follow RT 119 North to Clymer/Indiana Exit *RT 119 will turn into RT 286 West * Exit Jimmy Stewart Airport & Indiana -left lane* At light, bear right onto Philadelphia Street to 4th Street (Sheetz and Rite Aid on corner) *Turn right on N. 4th Street & Shryogk Ave. on left * Follow Shryogk Ave. to
	continue 2 1/2 blocks to Shryock Ave. on left * Follow Shryock Ave. to parking lot. (Turn at green chain fence)
From Saltsburg:	*RT 286 becomes Oakland Avenue. Follow this to Philadelphia Street. (Library & Church on corner) *Turn right onto Philadelphia Street and continue to N. 4th Street (Sheetz and Rite Aid on corner) *Turn left on N. 4th Street & continue 2 1/2 blocks to Shryock Ave on left * Follow Shryock Ave. to parking lot. (Turn at green chain fence)
From Kittanning:	*RT 422 to Indiana *Philadelphia Street Exit *Continue straight on Philadelphia Street to N. 4th Street (Sheetz and Rite Aid on corner) *Turn left on N. 4th Street & continue 2 1/2 blocks to Shryock Ave. on left * Follow Shryock Ave. to parking lot. (Turn at green chain fence)
From Punxsutawney:	* RT 119 South to Creekside Exit- *RT 119 then becomes N. 4h Street * Follow N. 4th Street to light at S & T Bank *continue straight through light to the first avenue/drive on the right. This is Shryock Avenue *follow Shryock Ave. to parking lot (Turn at green chain fence)
From Altoona:	*RT 220 to RT 22 to RT 422; Exit at Sixth Street and turn right. *Follow 6th Street to Philadelphia Street and turn right (old courthouse and Dollar Store on corner) *Continue on Philadelphia Street 2 blocks to 4th Street (Sheetz and Rite Aid on corner) *Turn left on N. 4th Street & continue 2 1/2 blocks to Shryock Ave. on left * Follow Shryock Ave. to parking lot. (Turn at green chain fence)



To Kennedy King Park	7	
NO PHYSICAL ADDRESS FOR THE PARK		
ADDRESS IS FOR FAITH TEMPLE CHURCH OF GOD – FIELD IS ACROSS THE STREET FROM THE CHURCH	Softball	
625 Knox Street Indiana, PA 15701		
From Pittsburgh:	*RT 22 To RT 119 North (to Indiana) *follow RT 119 North to Clymer/Indiana Exit *RT 119 will turn into RT 286 West *Exit Jimmy Stewart Airport & Indianaleft lane *at lightbear right onto Philadelphia Street *turn right onto North 5th Street— Indiana Fire Company & Subs and Suds on corner *continue on North 5th Street for 4 blocks *Senior High on left (you will pass the junior high) *go past the Senior High School *shortly past Lias Tire turn left onto Knox Street *field is on the left	
From Saltsburg:	*RT 286 becomes Oakland Ave. Follow to Philadelphia Street. (Library and church on corner) turn right onto Philadelphia Street * continue 4 blocks to N. 5 Street (you need to be in the left lane) *turn left onto North 5th Street—Indiana Fire Company & Subs and Suds on corner *continue on North 5th Street for 4 blocks *Senior High on left (you will pass the junior high) *go past the Senior High School *shortly past Lias Tire turn left onto Knox Street *field is on the left	
From Kittanning:	*RT 422 to Indiana *Philadelphia Street Exit *Continue straight on Philadelphia Street to N. 5th Street, need to be in the left turning lane after you pass 6th Street *turn left onto North 5th Street—Indiana Fire Company & Subs and Suds on corner *continue on North 5th Street for 4 blocks *Senior High on left (you will pass the junior high) *go past the Senior High School *shortly past Lias Tire turn left onto Knox Street *field is on the left	
From Punxsutawney:	* RT 119 South to Creekside Exit- *RT 119 then becomes N. 4th Street * Follow N. 4th Street *turn slight right onto Chevy Chase Street (street beside Bi-Lo) *turn right onto Knox Street *field is on the left	
From Altoona:	* RT 220 to RT 22 to RT 422; Exit at Sixth Street and turn right.  *Follow 6th Street to Philadelphia Street (Old Courthouse and Fox's Pizza) and turn right. *Continue on Philadelphia Street 1 block to 5th Street *(you need to be in the left lane) turn left onto North 5th Street—Indiana Fire Company & Subs and Suds on corner *continue on North 5th Street for 4 blocks *Senior High on left (you will pass the junior high) *go past the Senior High School *shortly past Lias Tire turn left onto Knox Street *field is on the left	




## To Indiana Country Club

#### 495 Country Club Road Indiana PA 15701 Phone: 724-465-5322

Boys' Golf Girls' Golf

*RT 22 to RT 119 North (to Indiana) *follow RT 119 North to Clymer/Indiana Exit *RT 119 will turn into RT 286 *Exit Jimmy Stewart Airport & Indiana-right lane *at light continue through to Philadelphia Street *At second stoplight turn right onto 4th street (Sheetz on the left and Rite Aid on the right) *Turn left onto 4th street) *Follow 4th street through one traffic light* Continue on 4th street (turns into 119 Hwy North) passing Bi-Lo on the left and Bob's Pizza on the right *At the top of the hill (Indiana Frame and Axle and Sadler's Cycle Sales on the left), turn right onto Country Club Drive.
*RT 286 becomes Oakland Ave. Follow to Philadelphia Street. (Library and church on corner) turn right onto Philadelphia Street * go through townat 4th & Phil. Street move to the left lane (Sheetz on the right corner and Rite Aid on the left corner) *Turn left onto 4 <sup>th</sup> street *Follow 4th street through one traffic light *Continue on 4 <sup>th</sup> street (turns into 119 Hwy North) passing Bi-Lo on the left and Bob's Pizza on the right *At the top of the hill (Indiana Frame and Axle and Sadler's Cycle Sales on the left), turn right onto Country Club Drive.
*RT 422 East *RT 422 will become Philadelphia Street *go through townat 4th & Phil. Street move to the left lane (Sheetz on the right and Rite Aid on the left) *Turn left onto 4 <sup>th</sup> street *Follow 4th street through one stoplight *Continue on 4 <sup>th</sup> street (turns into 119 Hwy North) passing Bi-Lo on the left and Bob's Pizza on the right *At the top of the hill (Indiana Frame and Axle and Sadler's Cycle Sales on the left), turn right onto Country Club Drive.
* RT 119 South to Creekside Exit *Follow RT 119 South past Kwik Fill Gas Station on the right and Dean's on the left* At the top of the hill (sign for Country Club/Indiana Community Center) turn left onto Country Club Drive.
*RT 422 off at RT 954 / 6th St. Ext. *Follow South 6th St. to Philadelphia St. (old courthouse and Fox's Pizza on corner) *at corner of 6th & Philadelphia St. turn right onto Philadelphia Street * go through townat 4th & Phil. Street move to the left lane (Sheetz on the right corner and Rite Aid on the left corner) *Turn left onto 4th street *Follow 4th street through one traffic light *Continue on 4th street (turns into 119 Hwy North) passing Bi-Lo on the left and Bob's Pizza on the right *At the top of the hill (Indiana Frame and Axle and Sadler's Cycle Sales on the left), turn right onto Country Club Drive.




### To White Township Recreation Complex

497 East Pike Indiana PA 15701 Phone: 724-463-8568

# Tennis Baseball Hockey Soccer (junior high) Cross-Country (junior high)

From Pittsburgh:	*RT 22 to RT 119 North (to Indiana) *follow RT 119 North to Clymer/Indiana Exit *RT 119 will turn into RT 286 *Exit Jimmy Stewart Airport & Indiana left lane *at light-turn left to East Pike *1/4 mile White Township Complex is on left (soccer fields are up the hill past the ice rink-blue building) If you see East Pike Elem. School you have gone past Complex, go back one driveway.
From Saltsburg:	*RT 286 becomes Oakland Ave. Follow to Philadelphia Street. (Library and church on corner) turn right onto Philadelphia Street * go through townat 2nd & Phil. Street move to the right lane *(do not go on by-pass) *stay right onto East Pike *1/4 mile White Township Complex is on the left (fields are up the hill past the ice rink-blue building) If you see East Pike Elem. School you have gone past Complex, go back one driveway.
From Kittanning:	*RT 422 East *RT 422 will become Philadelphia Street *go through townat 2nd & Phil. Street move to the right lane * stay right onto East Pike *(do not go on by-pass) *1/4 mile White Township Complex is on the left (fields are up the hill past the ice rink-blue building) If you see East Pike Elem. School you have gone past Complex, go back one driveway.
From Punxsutawney:	RT 119 South (to Indiana); Follow RT 119 to Clymer/Indiana Exit *RT 119 will turn into RT 286 West; Exit Jimmy Stewart Airport & Indiana -left lane* At light, bear left onto East Pike *1/4 mile White Township Complex is on the left (fields are up the hill past the ice rink-blue building) If you see East Pike Elem. School you have gone past Complex, go back one driveway.
From Altoona:	*RT 422 off at RT 954 / 6th St. Ext. *Follow South 6th St. to Philadelphia St. (old courthouse and Fox's Pizza on corner) *at corner of 6th & Philadelphia St. turn right onto Philadelphia Street * continue to East Pike *(do not go on by-pass) *stay right onto East Pike *1/4 mile White Township Complex is on the left (fields are up the hill past the ice rink-blue building) If you see East Pike Elem. School you have gone past Complex, go back one driveway.




### To IUP Aquatics Facilities

Indiana University of Pennsylvania 1011 South Drive Indiana, PA 15705 Phone: 724-357-2100

# Swimming Diving (Zink Hall and/or Memorial Field House)

From Pittsburgh:	*RT 22 to RT 119 North (to Indiana) *Take Wayne Avenue Exit (pass Holiday Inn on right). *Take Wayne Avenue until you reach Maple Street *Take a left on Maple *Go to second stop sign *Memorial Field House is on the left side *Zink Hall is the dark brick building on the left, just past the Field House.
From Saltsburg:	*RT 286E to Indiana *Pass Wal-Mart, Eat-'n-Park, Burger King and Exxon *Go down hill. *At bottom of hill, Carriage House Apartments on the left (5 pt. Intersection), take right and then a quick left* pass tennis courts on right* Zink Hall is dark brick building on right. *Memorial Field House is just past that on the right.
From Kittanning:	*RT 422 East *Exit RT. 286 (Oakland Avenue exit) *Take left on 286/Oakland Avenue *PassWal-Mart, Eat-n-Park, Burger King and Exxon *Go down hill. *At bottom of hill, Carriage House Apartments on the left (5 pt. Intersection), take right and then a quick left* pass tennis courts on right* Zink Hall is dark brick building on right. *Memorial Field House is just past that on the right.
From Punxsutawney:	*RT 119 South (to Indiana) *Take Indiana Exit – Philadelphia Street *Take a right onto Philadelphia Street * Take a left on 9 <sup>th</sup> Street until you reach 5 point intersection (just past Arby's) *At intersection, take a left and a quick left *Pass tennis courts on right * Zink Hall is dark brick building on right. *Memorial Field House is just past that on the right.
From Altoona:	*RT 422 off at RT 954 / 6th St. Ext. *Turn left onto Maple Street (a few hundred feet after the Indiana Hospital sign) *At 3 <sup>rd</sup> stop sign, Memorial Field House will be on left hand side. *Zink Hall is the dark brick building on the left, just past the Field House.



### Indiana University of Pennsylvania College Lodge

200 College Lodge Road Indiana, PA 15701

### **Cross-Country (senior high)**

From Pittsburgh:	*RT 22 to RT 119 North (to Indiana) *Take Wayne Avenue Exit (pass the
Ĭ	Holiday Inn on right. *Follow Wayne Avenue to Philadelphia Street – Giant
	Eagle/Get-Go on right at stop light (6 way intersection)continue driving
	leftKFC will be on the left and Sheetz on the right. *Turn left onto
	Philadelphia Street. *Continue on Philadelphia Street for approximately one-
	mile, turn right onto College Lodge Road (top of hill) *One mile on College
	Lodge Road turn right before the sign.
From Saltsburg:	*RT 286 becomes Oakland Ave. Follow Oakland Avenue to Philadelphia
	Street (Library and church on corner). *Turn left onto Philadelphia Street.
	*Continue on Philadelphia Street for approximately one-mile, turn right onto
	College Lodge Road (top of hill) *One mile on College Lodge Road turn right
	before the sign.
From Kittanning:	*RT 422 East. *Continue on 422 East; shortly past the White's Variety Store
	turn left onto College Lodge Road (top of hill). *One mile on College Lodge
	Road turn right before the sign.
From Punxsutawney:	RT 119 South (to Indiana). *Take Indiana Exit – Philadelphia Street.
	*Continue on Philadelphia to College Lodge Road on right (top of hill).
	*One mile on College Lodge Road turn right before the sign.
From Altoona:	*RT 422 off at RT 954 / 6th St. Ext. *Follow South 6th St. to Philadelphia St.
	(old courthouse and Fox's Pizza on corner). *At corner of 6th & Philadelphia
	St. turn left onto Philadelphia Street. *Continue on Philadelphia to College
	Lodge Road on right (top of hill). *One mile on College Lodge Road turn
	right before the sign.